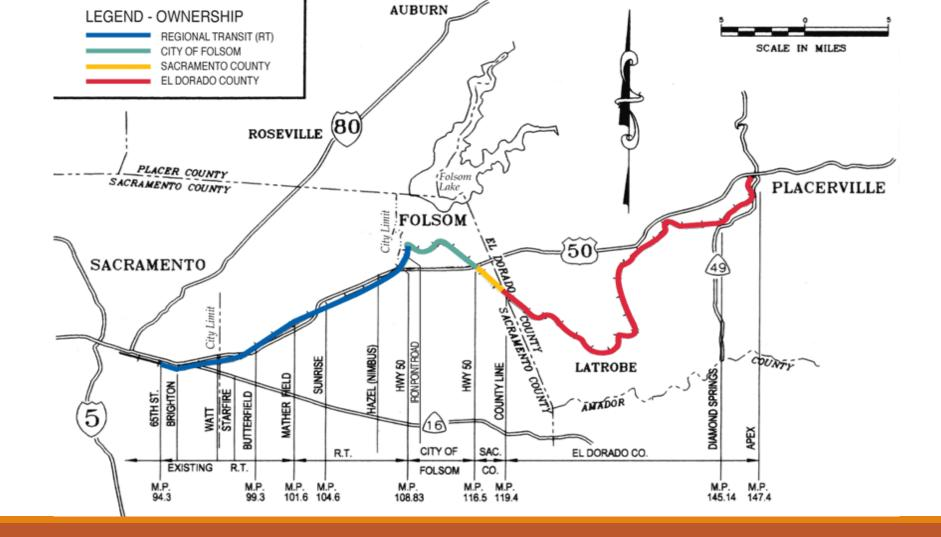
Sacramento Placerville Transportation Corridor Alternatives Analysis

EL DORADO COUNTY TRANSPORTATION COMMISSION





Sacramento Placerville Transportation Corridor

Goal of the Project

To give public officials and community members the technical analysis needed to make informed decisions about prioritizing, funding and implementing improvements to the SPTC that will provide the public with the greatest benefit.





Historic Station In El Dorado

Photo: El Dorado County Historical Museum



Maintenance of Way

Photo: Facebook El Dorado Western Railroad



Numerous active volunteers are working to improve the corridor

Transportation Modes

Reinstating Freight Rail

Light Rail

Excursion Train

Road Cycling

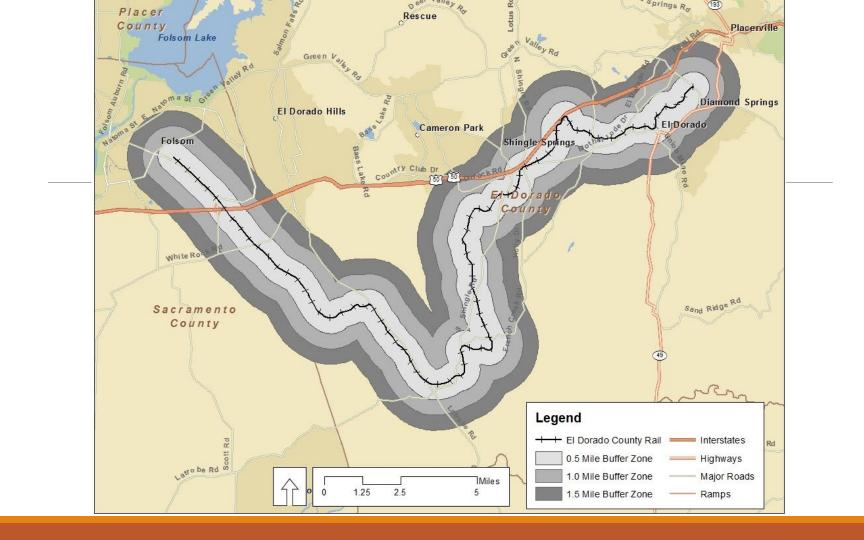
Mountain Biking

Equestrian

Hiking

Walking / Jogging





Characteristics of the SPTC

Sources: County of El Dorado, 2015; County of Sacramento, 2015; BAE, 2015.

Characteristics of the SPTC

Households				
Buffer Area	2010	2035		
0.5 Miles	6,200	11,900		
1.0 Miles	8,000	12,200		
1.5 Miles	7,700	10,400		
Total, Cumulative	21,900	34,500		

Jobs				
Buffer Area	2010	2035		
0.5 Miles	11,600	20,400		
1.0 Miles	9,900	17,400		
1.5 Miles	8,700	12,500		
Total, Cumulative	30,200	50,300		

Sources: Fehr & Peers, El Dorado County Transportation Model, 2015; BAE, 2015.





Case Study Findings



Overview of Case Study Trails

Heritage Rail Trail York County, Pennsylvania

User Visits: 281,145 per year

Length: 21.5 miles

Surface: Crushed Stone and Asphalt

Amenities:

Codorus Creek Hanover Junction & New Freedom Train Stations

Trail Usage:

Walking (24.8%) Cycling (54.9%) Nature Study (4.0%)

Proximity:

York, PA (0.0 miles) Baltimore, MD (30 miles) Washington D.C. (60 miles)



2012 Survey Results

	Percent of	Average
Spending Type	Respondents	Dollars Speng
Hard Goods	89%	\$356.59 (Annually)
Soft Goods	70%	\$13.28 (Person/Trip)
Lodging	6%	\$92.67 (Per Night)
Total Spending		\$7,720,760 (Annually)



Heritage Rail Trail



Heritage Rail Trail – Steam Engine

Sacramento Placerville Transportation Corridor El Dorado County, California

User Visits: 821,500 path users per year 50,000 rail riders per year

Length: 31.0 miles

Surface: Rails with Asphalt Path

Amenities:

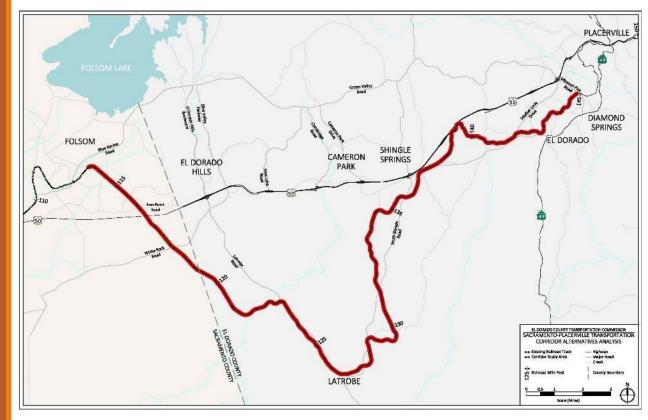
Historic Rail Park Scenic vistas Great weather all year Extension of the ARP

Usage:

Local Users (70.0%) Non-Local Users (30.0%)

Proximity:

Folsom, CA (0.0 miles) Placerville, CA (2.0 miles) Sacramento, CA (25 miles)



2035 Projections		
Spending Type	Annual Average Dollars Spent	
Soft Goods		\$7,877,980
Hard Goods		\$2,710,560
Lodging		\$1,933,900
Rider Fees		\$390,000
Total Spending	\$	12,912,440



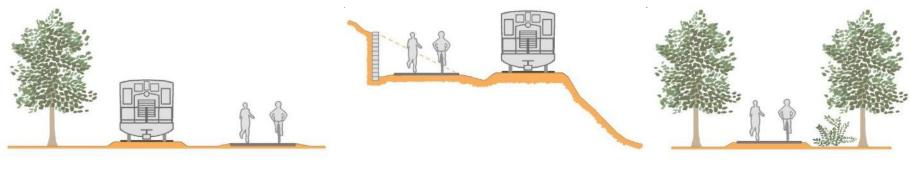
El Dorado Western Railroad



PSVRR Howard #8 debuted during RailFest 2014



Hikers and bikers enjoy the corridor



Path off of the rail bed

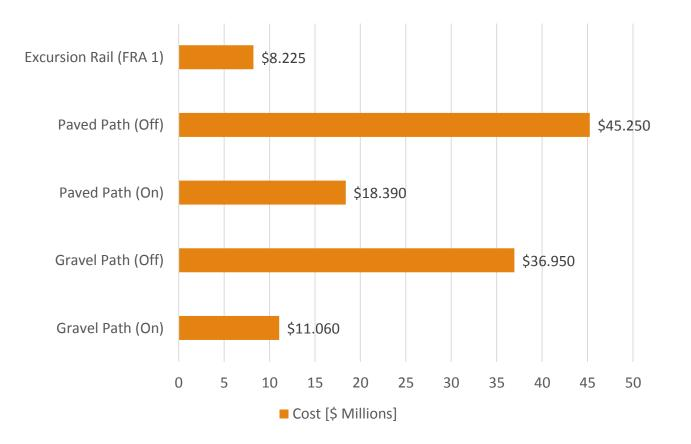
Path off of the rail bed CONSTRAINED Path on the rail bed

Typical Path Sections



34 Roadway Crossings

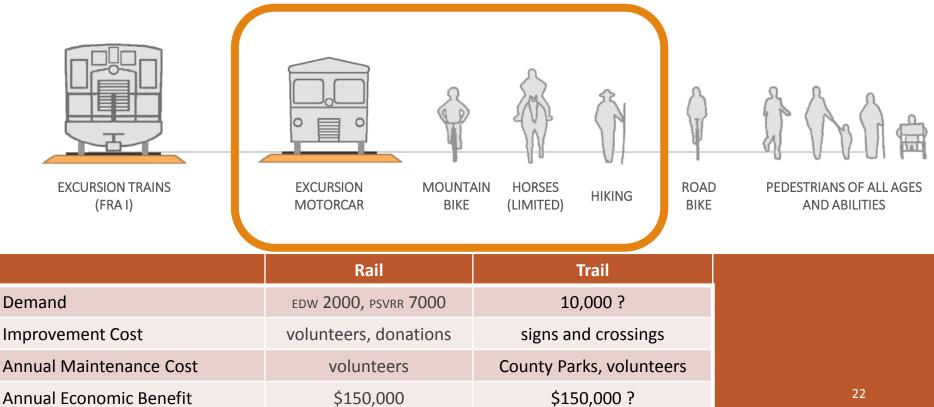
Comparative Costs

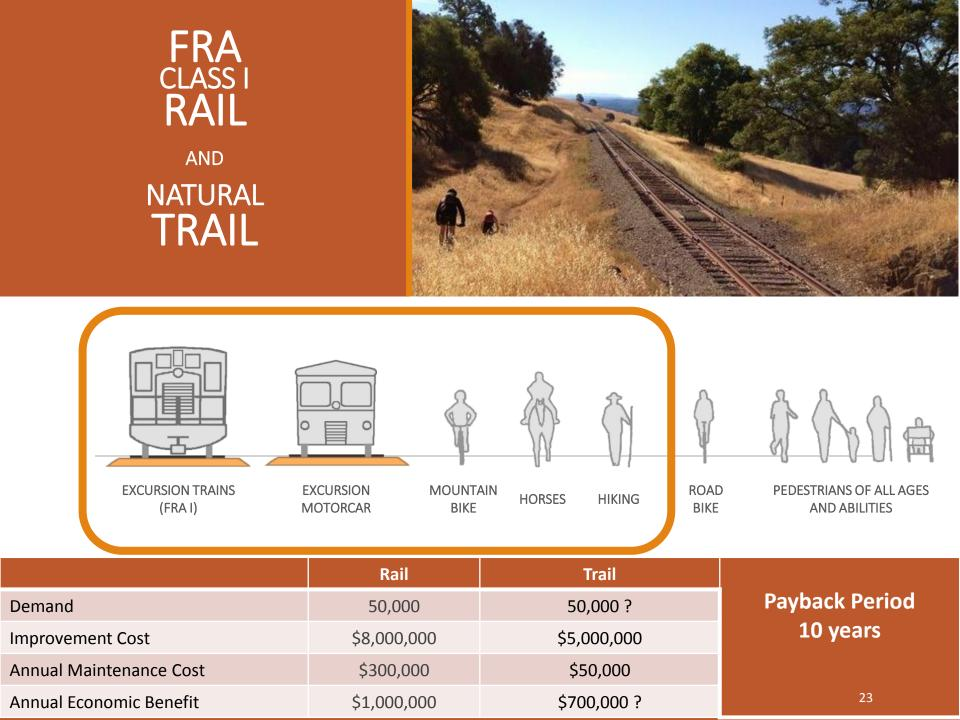


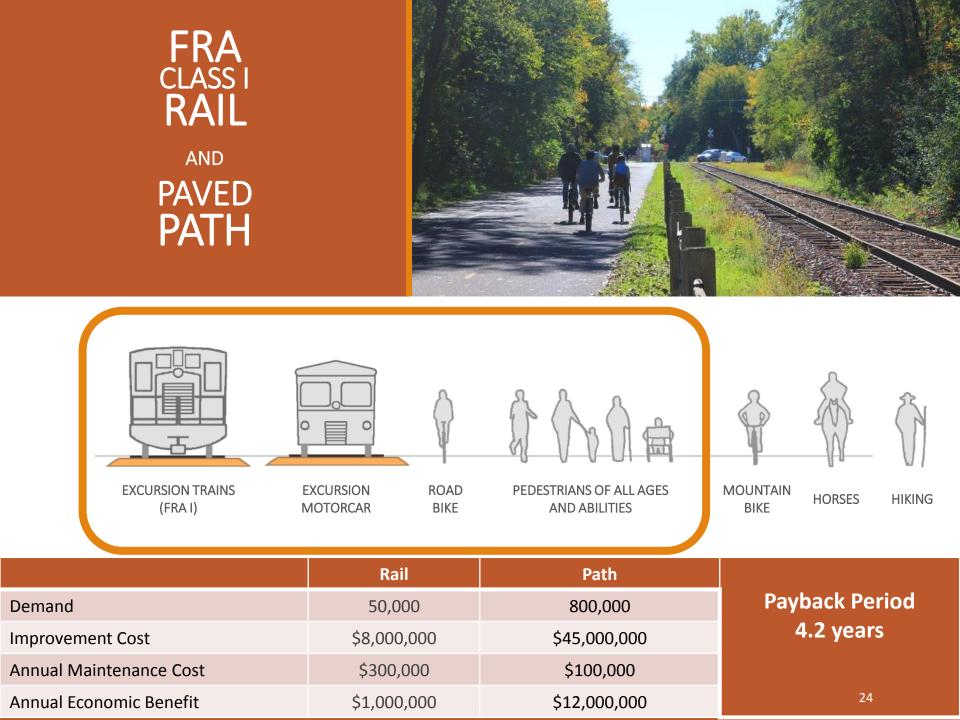



EXISTING CONDITIONS





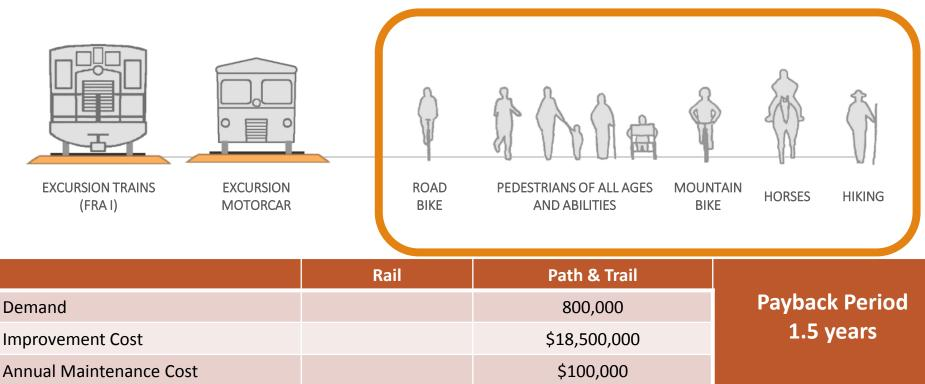






Annual Economic Benefit





\$12,000,000

25



Questions?